## Private Property and the Common Good

"Few ideas have bred more mischief in recent times, for the beauty and health of landscapes and communities, than the belief that privately owned land is first and foremost a market commodity that its owner can use in whatever way earns the most money." Eric Freyfogle, *The Land We Share*, 2003



# Four Ways Our Society Justifies the Right to Private Property

"I was here first"

• John Locke's Labor Theory

• Personality Theory

Aggregate Social Utility



# Why Should We Care About Land-Use Management?



•Human Population Growth & Household Dynamics

• Habitat Fragmentation

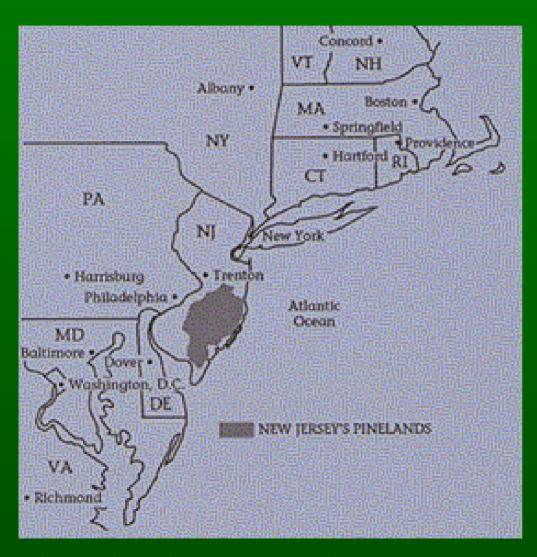
•Increasing desire for accessible wilderness



Newark, NJ

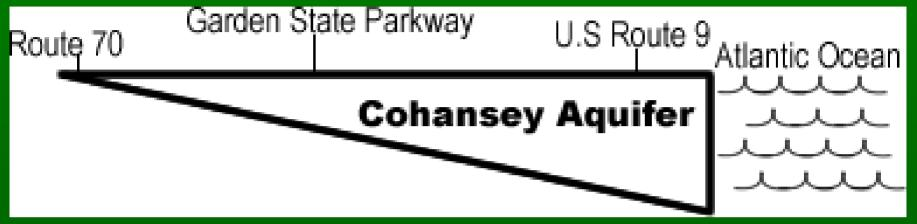


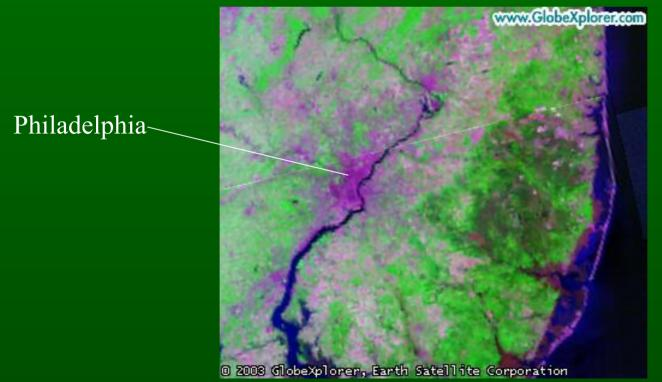
#### What are the Pinelands?



- an ecological area covering 1.4 million acres
- •Larger than the state of Rhode Island
- •Larger than either Yosemite, Grand Canyon, or Great Smokey Mountain National Parks

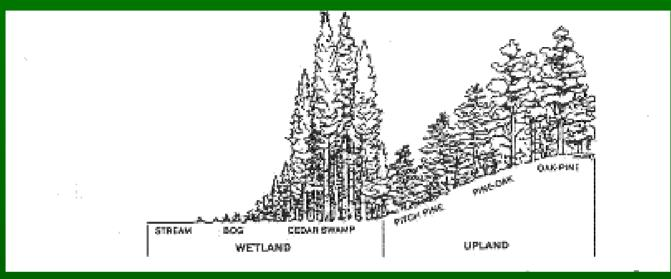









Tuckahoe River











Cranberries and Huckleberry bushes



Blueberries






Teaberry and Lichens













#### Before the Pinelands National Reserve



- •Pinelands Environmental Council (PEC) formed by state law 1972
- •Written by Burlington-Ocean County appointed Citizen's Advisory Committee
- •12 of 15 members appointed by County Freeholders; 2 representatives from Growers' Associations; 1 appointed member by DEP

#### Before the Pinelands National Reserve



PEC Areas of Critical Regional Concern:

•Tidal marshes

Dwarf forests

- •Freshwater wetlands
- •Forked River Mountain Area

#### Before the Pinelands National Reserve



- •Pinelands Review Committee created by Governor Byrne in 1977
- •16 public members (some from outside the Pinelands)
- •Additional representatives from state departments of Agriculture, Community Affairs, and Environmental Protection
- •Local government and agricultural interests, home building industry, and conservation/environmental groups
- •Governor-Chair

#### Pinelands National Reserve



•Federal legislation in Section 502 in National Parks & Recreation Act 1978

Legislation included:

- •Planning Committee (1 Dept. of Interior, number of government appointees)
- •Reserve 1.1 million acres
- •Immediate halt to all development projects in core
- •\$26 million for "critically sensitive" land purchase

#### Pinelands National Reserve



#### ...then in New Jersey:

•Executive Order 71 creates
Pinelands Planning CommissionFebruary 1979

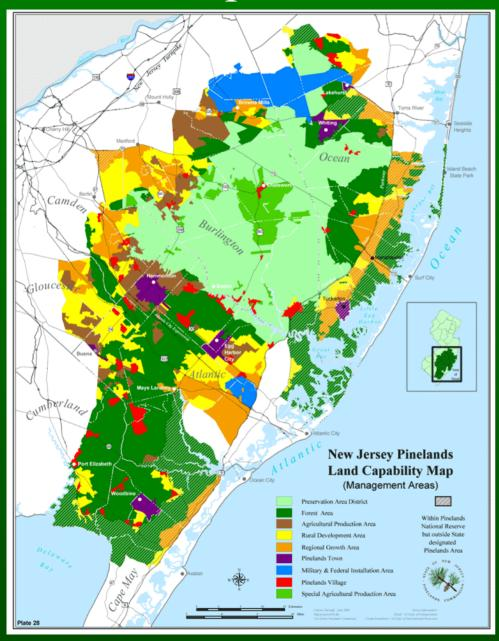
•Pinelands Preservation Act decides boundaries of Preservation and Protection Areas and determines role of Pinelands Planning Commission-June 1979

## Comprehensive Management Plan



- •Written by Pinelands Commission and adopted in November 1980
- •Compromise between local economics and environmental values of land
- •Local municipalities required to bring local zoning plans in line with CMP
- •Pinelands Commission to have final word on development initiatives in Pinelands National Reserve

## Comprehensive Management Plan

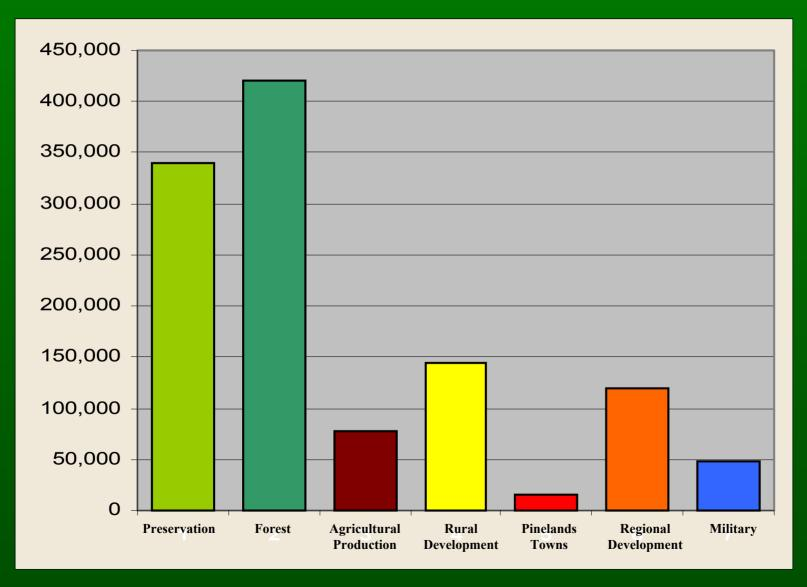


Land-use management strategy outlined in CMP

- 3 components of CMP
- •Zoning of land-use management areas
- •Project performance standards
- •Pinelands Development Credits

## Zoning Areas in Pinelands National Reserve


Number of Acres in Each of 7 Land-Use Zones Outlined in the CMP



#### Preservation Area



- •Identified as land especially susceptible to environmental degradation
- •No additional development



#### Forest Area



- •Only 1/4 publicly owned
- •1 Residential Unit (RU) per 15.8 acres of privately owned land
- •Limited Residential
  Development to 3.2 acres per
  1 RU

## Agricultural Production Area

•Development only permitted to farmers or employees of farmers

•1 RU per 10 acres of privately owned land, but only 3.2 acres per RU


Decided based on suitable soils

Also Special Agricultural
 Production Areas in Preservation
 Core





### Rural Development Area



- •Intended to be buffer zone in Protection area between outside municipalities and core of Pinelands National Reserve
- •1 RU per 3.2 acres of privately owned land



## Pinelands Towns & Villages

- •6 towns & 59 Villages
- •Development must be compatible with existing pattern of settlement



## Regional Growth Area

- •Where future development is meant to be concentrated
- •Range from 1.0-3.5 RUs per acre of privately owned land
- •Dependent on existing pattern of development



•Mt Laurel clause- 10% of residential development must be affordable for low-income families

## Military & Federal Installation Areas



- •Fort Dix Military Reservation
- Federal Aviation Administration
   Technical Center in Atlantic
   County
- •McGuire Air Force Base
- •Naval Air Engineering Center at Lakehurst

#### Performance Standards



Designed to protect natural resources and historical sites

### Pinelands Development Credit Program

Primarily for Preservation and Agricultural Production Areas

#### **In Preservation Area:**

- •1 unit of credit for 39 acres of upland
- •0.2 units of credit for 39 acres of wetlands



#### In Agricultural Production Area:

- •2 units of credit for 39 acres of uplands
- •2 units of credit for 39 acres of wetlands used for berry production
- •0.2 units of credit for other wetlands

# Is the Comprehensive Management Plan effective in controlling growth?





Present-Day Photo from Space

#### A Local Connection

# **Lenape Regional High School District:**

Lenape High School, Medford, NJ

(Mt.Laurel)

Cherokee High School, Marlton, NJ

(Marlton)

Shawnee High School, Medford, NJ

(Medford, Medford Lakes)

Seneca High School, Tabernacle, NJ

(Southampton, Tabernacle, Woodland, Shamong)

